QuickTime™ and a YUV420 codec decompressor are needed to see this picture.

Climate and Atmospheric Circulation of Mars: Introduction and Context

Peter L Read

Atmospheric, Oceanic & Planetary Physics, University of Oxford

Motivating questions

- Overview and phenomenology
 - Planetary parameters and 'geography' of Mars
 - Zonal mean circulations as a function of season
 - CO₂ condensation cycle
- Form and style of Martian atmospheric circulation?
- Key processes affecting Martian climate?
- The Martian climate and circulation in context.....comparative planetary circulation regimes?

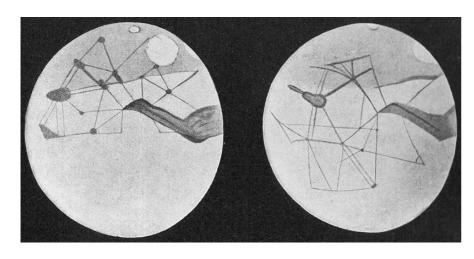
Books?

- D. G. Andrews Intro.....
- J. T. Houghton The Physics of Atmospheres (CUP) ALSO
- I. N. James Introduction to Circulating Atmospheres (CUP)
- P. L. Read & S. R. Lewis The Martian Climate Revisited (Springer-Praxis)


Ground-based observations

Percival Lowell

Lowell Observatory (Arizona)



[Image source: Wikimedia Commons]



Mars from
Hubble
Space
Telescope



Mars Pathfinder (1997)



Mars Exploration Rovers (2004)

Orbiting spacecraft:

Mars Reconnaissance Orbiter (NASA)

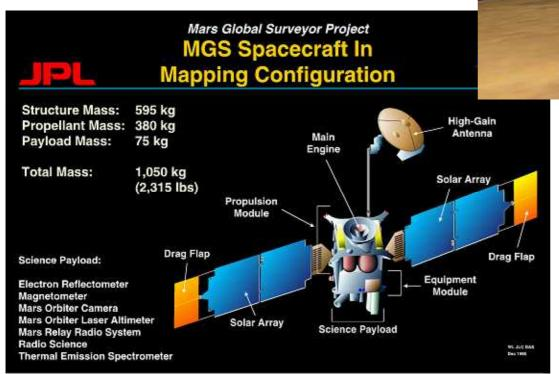





Image credits: NASA/JPL/Caltech

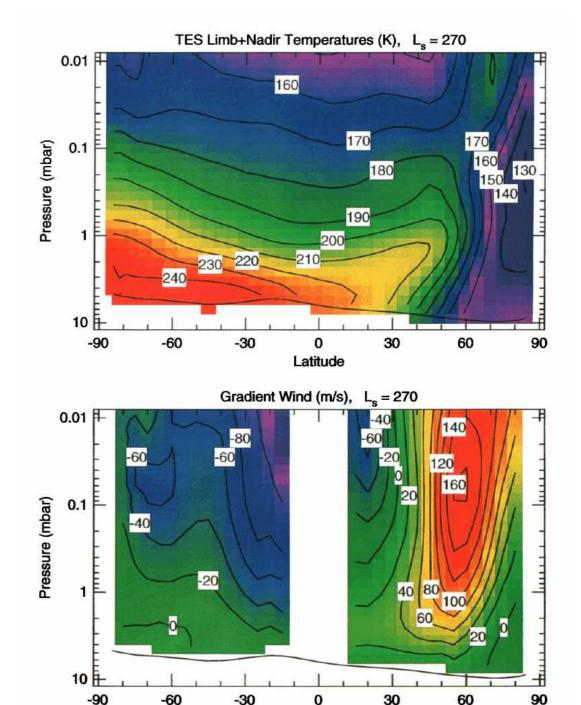
Mars Express orbiter (ESA)



- Stereo imaging
- Infrared sounding/mapping
- UV/visible/radio occultation
- Subsurface radar
- Magnetic field and particle environment

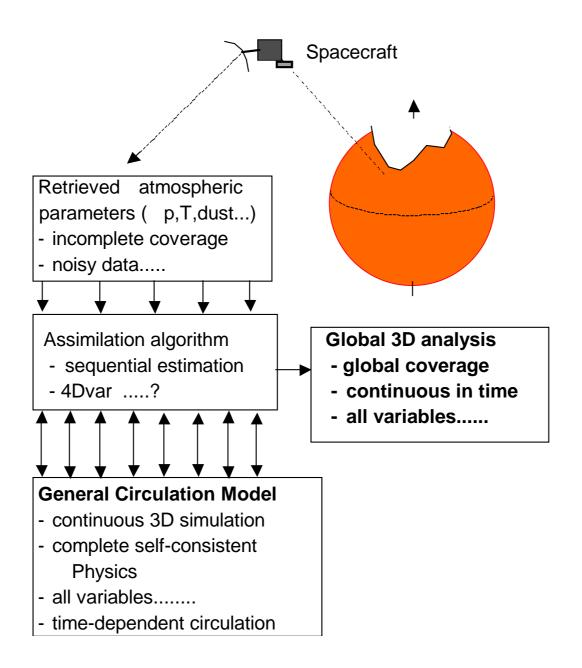
MGS/TES Atmospheric mapping

From: Smith et al. (2000) J. Geophys. Res., 106, 23929

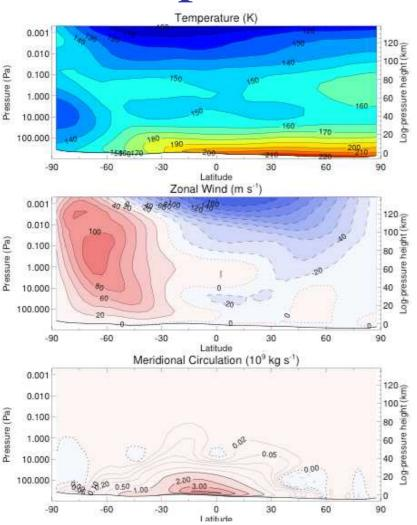


Latitude

DATA ASSIMILATION



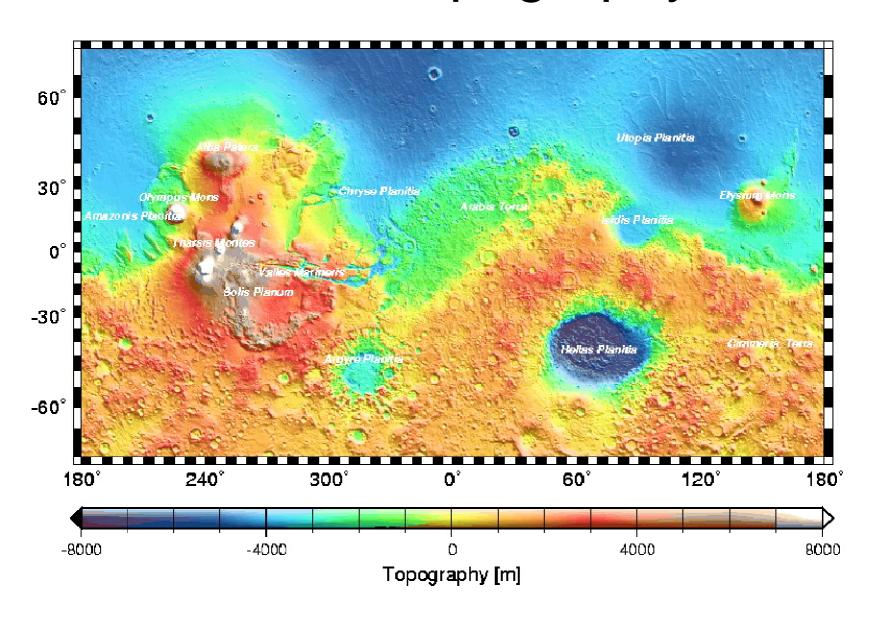
LMD-Oxford/OU-IAA European Mars Climate model



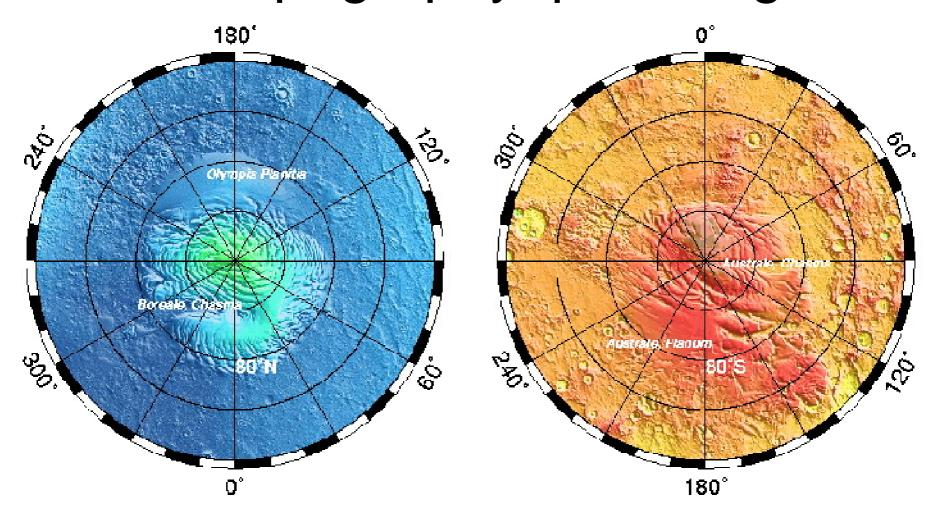
- Global numerical model of Martian atmospheric circulation (cf Met Office, NCEP, ECMWF...)
- High resolution dynamics
 - Typically T31 (3.75° x 3.75°)
 - Most recently up to T170 (512 x 256)
 - 32 vertical levels stretched to ~120 km alt. (s = p/p_s)
 - Surface topography & thermal properties
- Radiative transfer (solar heating and IR cooling)
- Seasonal and diurnal cycles
- CO₂, dust and H₂O transport
- Boundary layer mixing
- Sub-gridscale orographic drag

	Earth	Mars
Mean orbital radius (10 ¹¹ m)	1.50	2.28
Distance from Sun (AU)	0.98 - 1.02	1.38 - 1.67
Orbital eccentricity	0.017	0.093
L_s of perihelion (°)	281	251
Planetary obliquity	23.93°	25.19°
Rotation rate, $\Omega (10^{-5} \text{ s}^{-1})$	7.294	7.088
Solar day, sol (s)	86,400	88,775
Year length (sol)	365.24	668.6
Year length (Earth days)	365.24	686.98
Equatorial radius (10 ⁶ m)	6.378	3.396
Surface gravity, $g \text{ (m s}^{-2})$	9.81	3.72
Surface pressure (Pa)	101,300	600 (variable)
Atmospheric constituents (molar ratio)	N ₂ (77%)	CO ₂ (95 %)
	O_2 (21 %)	N ₂ (2.7 %)
	H ₂ O (1 %)	Ar (1.6 %)
	Ar (0.9 %)	$O_2 (0.13 \%)$
Gas constant R (m ² s ⁻² K ⁻¹)	287	210
c_p/R	3.5	4.4
Mean Solar Constant (W m ⁻²)	1367	589
Bond Albedo	0.306	0.25
Equilibrium temperature, T_e (K)	256	210
Scale height, $H = RT_e/g$ (km)	7.5	10.8
Surface temperature (K)	230-315	140-290
Dry adiabatic lapse rate (K km ⁻¹)	9.8	4.5
Buoyancy frequency, N (10 ⁻² s ⁻¹)	1.1	0.6
Deformation radius, $L = NH/\Omega$ (km)	1100	920

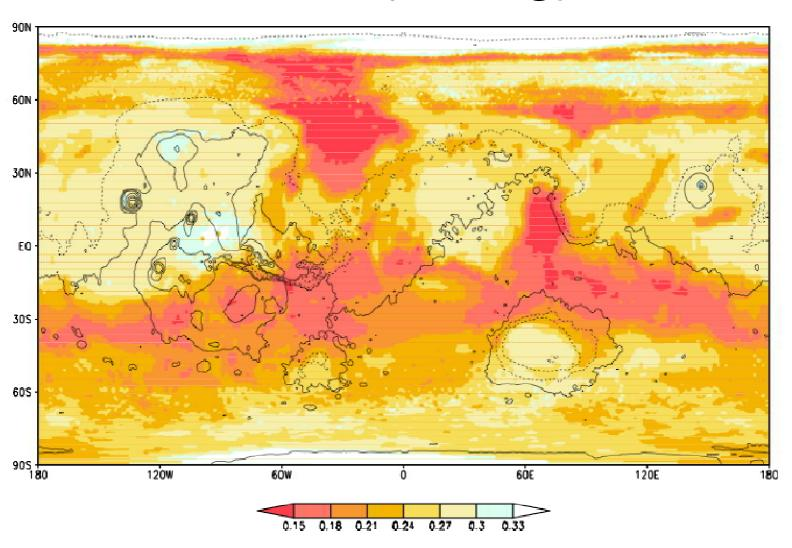
MOLA Topography



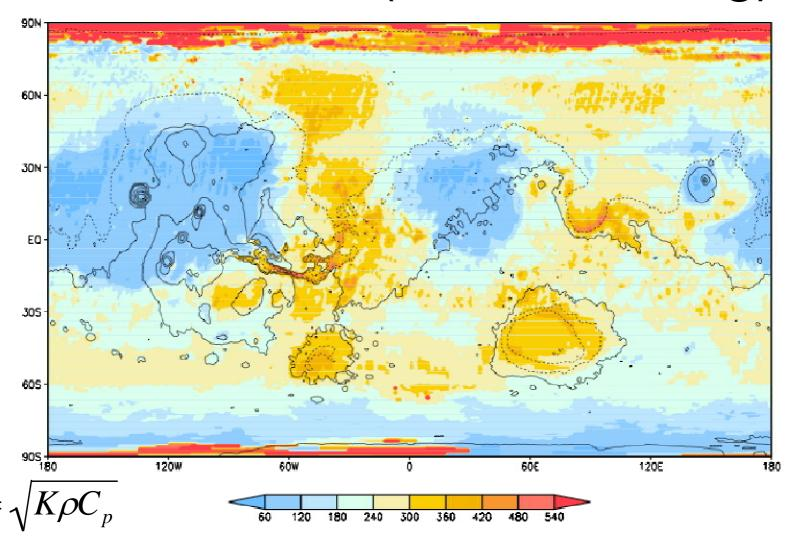
MOLA topography: polar regions



Mars surface properties: albedo (Viking)



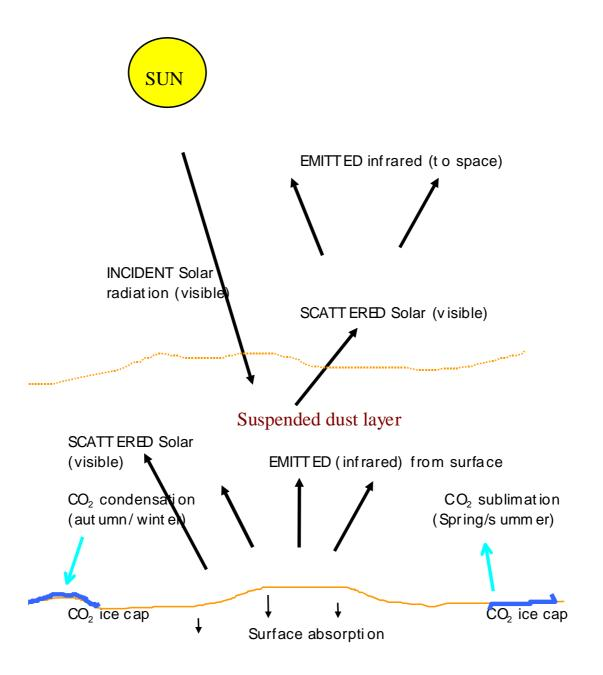
Mars surface properties: thermal inertia (MGS + Viking)



Physical processes needed to model large-scale atmosphere

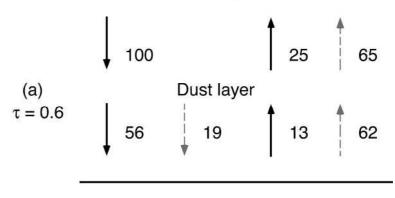
- Radiative transfer
 - Solar heating of surface, and atmosphere via dust absorption
 - Infrared CO₂ band cooling (especially around 667 cm⁻¹)
 - nonLTE near-infrared heating of CO₂ and nonLTE cooling effects above ~60-80 km.
- Surface processes, thermal diffusion in soil model
- Convective mixing
- Planetary boundary layer
 - Turbulence closure
- Orographic drag and internal gravity wave breaking
- CO₂ condensation, snow and sublimation (NB peculiar to Mars)
- Radiatively interactive dust transport, lifting and deposition
- Water vapour transport, sources and sinks.....

SCHEMATIC ENERGY BUDGET



Quantitative energy budget

- Mid-latitude energy radiative energy fluxes
 - Roughly in balance
 - Computed in UK Mars GCM
- 100 (arbitrary) units of solar input [solid]
- ~90-100 (arbitrary) units of infrared emission to space
- Absorption of solar radiation by dust and at surface



Top of atmosphere

Surface

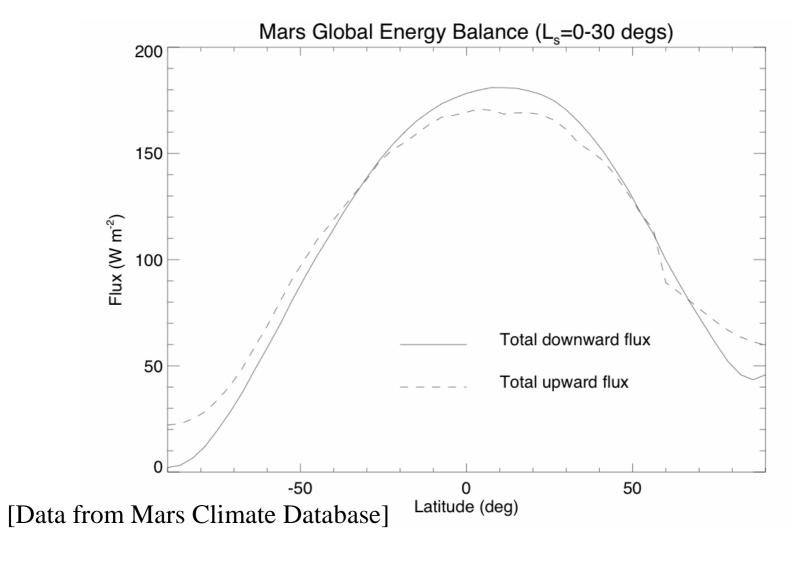
Top of atmosphere

(b) $\tau = 5.0$ Dust layer

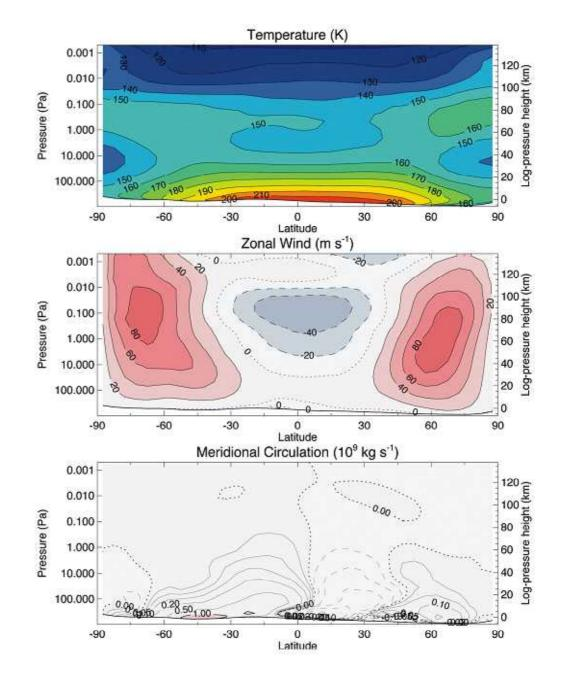
12 44 3 63

Surface

Global Energy Budget



Mars
Annual
mean
circulation
[Read & Lewis
2004]

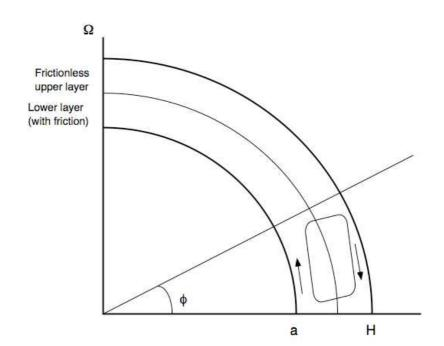


Seasonal variations of the zonal mean circulation on Mars (Oxford MGCM)

QuickTime[™] and a Animation decompressor are needed to see this picture.

Held-Hou model of Hadley circulations

- 'Nearly inviscid' symmetric Hadley circulation
 - Held & Hou, *J. Atmos. Sci.*, *37*, 515-533 (1980)
- Upper (poleward) branch conserves angular momentum
- Zonal flow 'balanced'
 - Geostrophic/thermal wind
 - Cyclostrophic?
- Surface winds assumed to be 'small' (~0)
- Thermal 'eddy diffusion' assumed negligible



Held & Hou analytical model of Hadley circulation

• Take a radiative equilibrium potential temperature profile, θ_E

$$\theta_E = \theta_{E0} - \frac{2}{3}\Delta\theta P_2(\sin\phi) \approx \theta_{E0} - \frac{\Delta\theta}{a^2}y^2$$
 [noting $\sin\phi \approx y/a$]

• Find a zonal wind, u_M , which conserves angular momentum from the equator $(m = a^2 = a^2 \cos^2 \phi + ua \cos \phi)$

$$u_M = \frac{\Omega a^2 \sin^2 \phi}{a \cos \phi} \approx \frac{\Omega y^2}{a}$$

Approximate vertical wind shear and apply the thermal wind eqn

$$\frac{\partial u}{\partial z} \approx \frac{u_M}{H} = \frac{\Omega y^2}{aH} = -\frac{g}{2\Omega \theta_0 \sin \phi} \frac{\partial \theta}{\partial y}$$

• Rearrange and integrate to find θ_M , consistent with AM conservation

$$\frac{\partial \theta}{\partial y} = -\frac{2\Omega^2 \theta_0}{a^2 g H} y^3; \text{ so that } \theta_M = \theta_{M0} - \frac{\Omega^2 \theta_0}{2a^2 g H} y^4$$

- The Hadley cell lies between $y = \pm Y$ with $\theta = \theta_F$ for |y| > Y
 - Offsets $\theta_M = \theta_E$ at $y = \pm Y$
 - No net heating/cooling across the Hadley regime so, assuming heating is linear in $\theta_{\rm E}-\theta_{\rm M}$

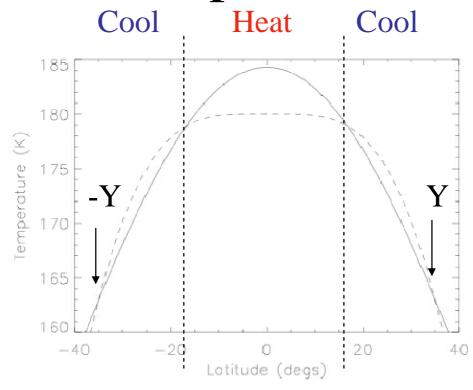
$$\int_{0}^{Y} \theta_{M} dy = \int_{0}^{Y} \theta_{E} dy$$

• This gives two equations which can be solved for Y and $\theta_E - \theta_M$

$$Y = \left(\frac{5gH\Delta\theta}{3\Omega^2\theta_0}\right)^{\frac{1}{2}} \qquad \theta_{E0} - \theta_{M0} = \frac{5gH\Delta\theta^2}{18a^2\Omega^2\theta_0}$$

• For typical Earth values, Y ~ 2000 km and $\theta_E - \theta_M \sim 0.8 \, \mathrm{K}$

Held-Hou temperature structure



• Heating rate determined by difference between θ_M and θ_E

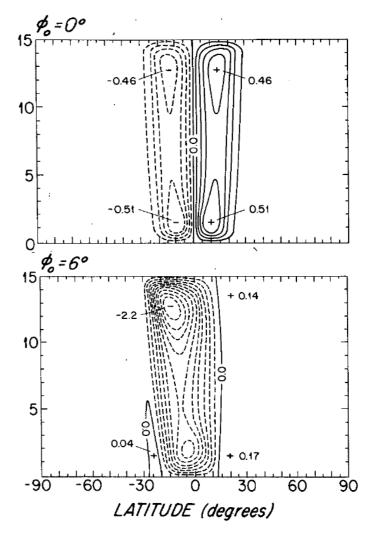
Held-Hou temperature structure

(off-equator)
Heat Cool 1.00 0.98 0.96 0.94 0.92 LATITUDE (deg)

- Heating rate determined by difference between θ_M and θ_E
- Lindzen & Hou (1988, *J. Atmos. Sci.*, **45**, 2416)

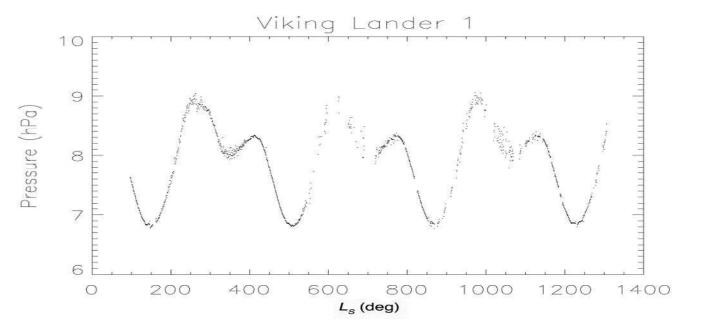
Held-Hou modified for offequatorial heating

- Original Held-Hou model designed for solar heating centred on the equator
- Can also modify for offequatorial heating distribution
 - Lindzen & Hou (1988, *J. Atmos. Sci.*, 45, 2416)
- Small offset leads to almost complete dominance of one Hadley cell

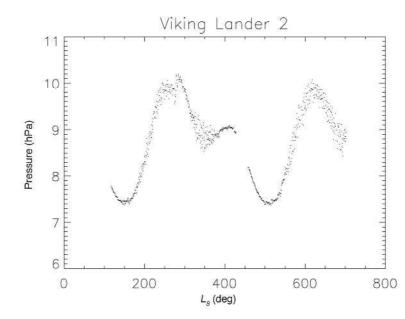


Pressure variations

• VL1 (23°N)

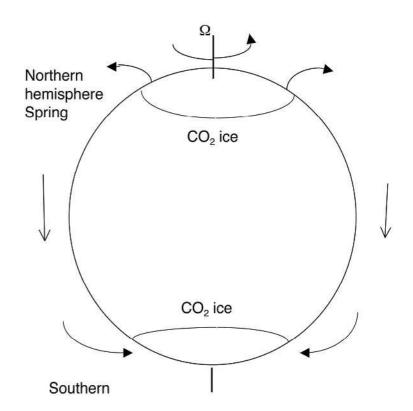


• VL2 (48°N)

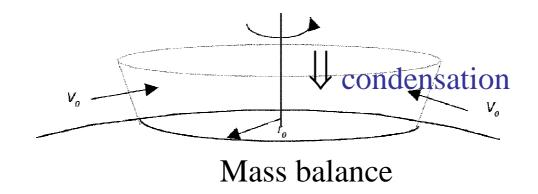


Seasonal CO₂ cycle on Mars: condensation flow

- CO₂ sublimes/condenses at T~140 K (around p~600 Pa)
- Latent heat $L = 5.9 \times 10^5 \text{ J kg}^{-1}$
- This temperature is regularly reached during polar winter on Mars, so that a substantial mass of CO₂ is transported between the poles during the seasonal cycle
- ~1/3 of atmospheric mass condenses onto winter pole
- How does this modify the atmospheric circulation?



Seasonal CO₂ condensation



- To answer these questions we formulate a simple model, based on the assumption that, during polar night, the condensation rate for CO₂ ice is determined by a *local* energy balance such that
- Radiative heat loss = latent heat release on condensation
- Thus for unit area at the condensation temperature T_c

$$\varepsilon \sigma T_c^4 = L \partial M_c / \partial t$$

where M_c is the mass of condensate per unit area.

Mass balance

• Consider mass coming from the other hemisphere to condense onto the winter pole. We conserve mass across a vertical 'cylindrical' surface at radius r_0 from the pole. Thus

$$\int_{0}^{r_{0}} \partial M_{c} / \partial t 2 \pi r dr = \int_{0}^{\infty} v_{0} \rho 2 \pi r_{0} dz$$

• If we take the density variation with height to be $\rho = \rho_0 \exp(-z/H)$, where *H* is the density scale height (around 10km on Mars) then we can evaluate the above integrals

$$2\pi r_0 H v_0 \rho_0 = \pi r_0^2 \varepsilon \sigma T_c^4 / L$$

• So that we can evaluate the vertically-averaged meridional wind v_0 as

$$v_0 = \varepsilon \sigma T_c^4 r_0 / [2\rho_0 HL]$$

• Putting in suitable numbers for Mars gives $v_0 \sim 0.5 \text{ m s}^{-1}$

Implications for zonal wind?

• To estimate this, simplify the zonal equation of motion

$$\partial u / \partial t + fv \approx -u / \tau_{drag}$$

• Where f is the Coriolis parameter and τ_{drag} a frictional time-scale. In the steady state

$$u \approx -f v_0 \tau_{drag}$$

- For Mars, take $f \sim 10^{-4}$ s⁻¹, $\tau_{drag} \sim 2$ days and $v_0 \sim 0.5$ m s⁻¹. This gives $u \sim 10$ m s⁻¹.
- Such a flow is significant close to the ground, but only a small perturbation to the zonal wind in the middle and upper atmosphere.

Effects of topography: geostrophic contours

• Potential vorticity equation for the nonlinear free surface equations (derived in Further GFD eq. 14)

$$\left(\frac{\partial}{\partial t} + u\frac{\partial}{\partial x} + v\frac{\partial}{\partial y}\right)\left(\frac{f+\xi}{h}\right) = 0$$

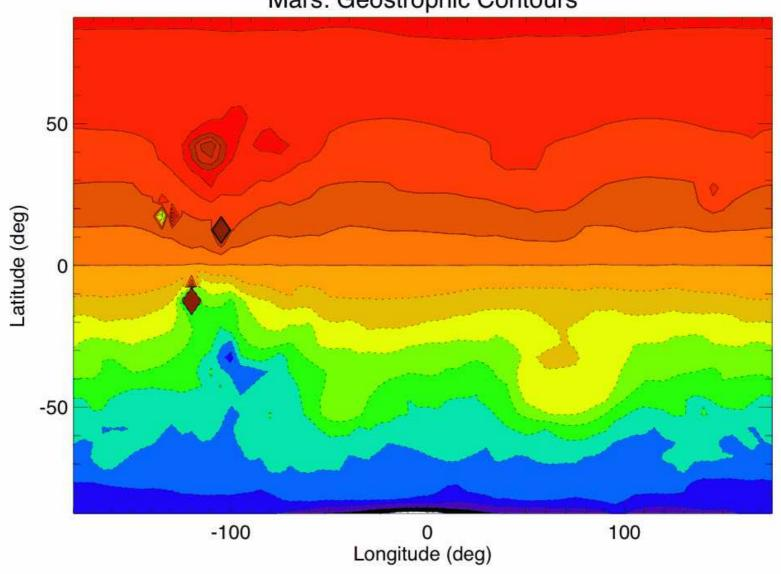
- Where ξ is the *relative* vorticity and h the depth of a fluid column.
- For weak flow

$$\frac{f+\xi}{h} \approx \frac{f}{h}$$

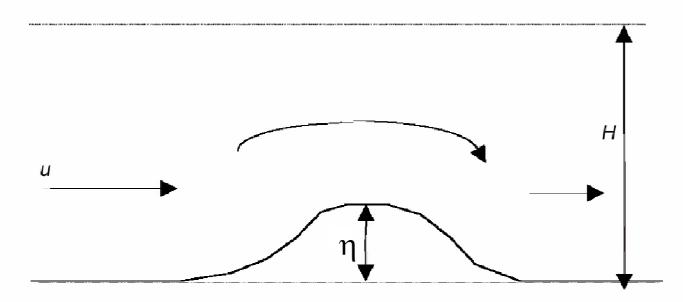
- If PV is conserved, we therefore expect flow to follow contours of f/h.
- We can plot $f/(H \eta)$ as an estimate of the fluid 'depth', if H is the atmospheric scale height and $\eta(x,y)$ is the height of the topography.
- Note that this *only* applies if the flow is weak and on timescales over which PV is conserved. These may be short (~days) on Mars where diabatic processes are strong.

Effects of topography:

Mars: Geostrophic Contours



Effects of topography: stationary Rossby waves



• Consider the effects of topography on a zonal flow *u* as generation of uplift. This can be analysed using the quasi-geostrophic *vorțicity equation*

(1)
$$\left(\frac{\partial}{\partial t} + u_g \frac{\partial}{\partial x} + v_g \frac{\partial}{\partial y} \right) \zeta = f_0 \frac{\partial w_a}{\partial z}$$

• Where the absolute vorticity ζ is $\zeta = f_0 + \beta y - \frac{\partial u_g}{\partial y} + \frac{\partial v_g}{\partial x}$

Stationary Rossby waves

• Over topography, η , the flow is deflected upwards with speed w at the lower boundary, so

$$\frac{\partial w_a}{\partial z} \approx -\frac{w}{H} = -\frac{\mathbf{u}_g \cdot \nabla \eta}{H}$$

- Now consider *barotropic flow* and *linearise* (1) about a steady, uniform, zonal flow U(y), so that $u_g = (U+u,v)$.
- Neglecting products of u, v, η and their derivatives, the vorticity equation becomes

$$U\frac{\partial\nabla^{2}\psi}{\partial x} + v\left(\beta - \frac{\partial^{2}U}{\partial y^{2}}\right) = -f_{0}\frac{U}{H}\frac{\partial\eta}{\partial x}$$
(2)

• Where $(u, v) = (- \sqrt{\|\psi/\|}y, \sqrt{\|\psi/\|}x)$

Look for wave-like solutions

$$\psi = \psi_0 \exp(i[kx + ly])$$
, so $\nabla^2 \psi = -(k^2 + l^2)\psi = -K^2 \psi$

• Take topography to be composed of a series of wave-like components

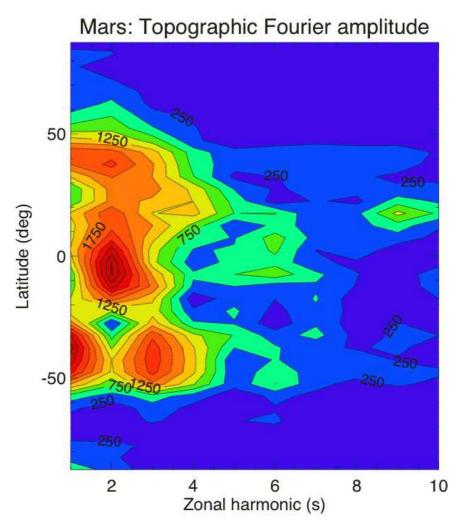
$$\eta = \eta_0 \exp(i[kx + ly]).$$

• We can now solve (2) for the amplitude of ψ for each wavenumber K to give

$$\psi_0 = \frac{f_0 \eta_0}{(H[K^2 - \beta'/U])}$$

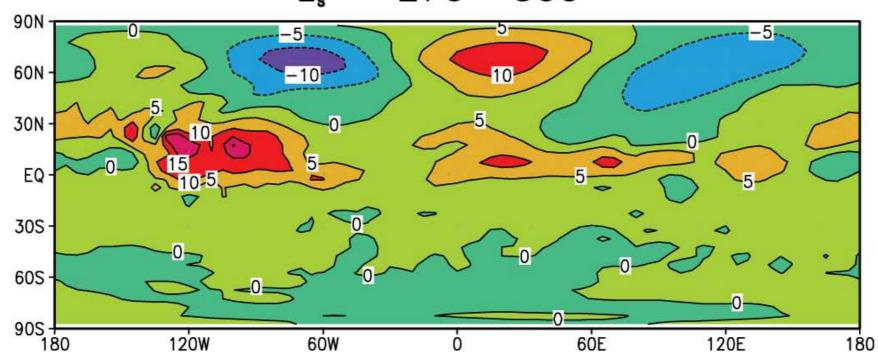
- Where $\beta' = \beta \mathcal{P}U/\mathcal{T}y^2$
- There is a resonant response to topography at $K = \sqrt{\beta'/U}$
- [Compare the *Charney-Drazin criterion* for stationary waves.]
- For Mars, this implies stationary waves of planetary wavenumbers 1-3 might be expected in the *winter* hemisphere ONLY (so U > 0).

Stationary waves: Mars topographic spectrum



Stationary waves: NH Winter

$$L_s = 270^{\circ} - 300^{\circ}$$



(meridional velocity v, m s⁻¹)

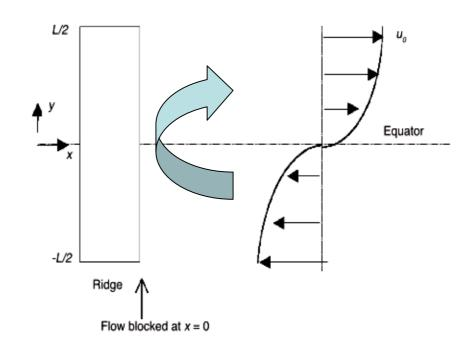
Stationary waves: SH Winter

 $L_{s} = 90^{\circ} - 120^{\circ}$ $\begin{array}{c} 90N \\ 60N \\ 30N \\ \hline \\ 80 \\ 120W \\ 60W \\ 0 \\ \end{array}$

(meridional velocity v, m s⁻¹)

Western boundary currents: 'Monsoon circulations'

- Mars has major continent-sized mountain ridges which cross the equator. These rise to altitudes comparable to the pressure scale height and can block flow at low latitudes.
- These obstacles can facilitate northsouth flow across the equator (normally inhibited by PV constraints) in the lower branch of the Hadley circulation inf the form of frictional (or inertial) western boundary currents.
- Such flows are similar to those occurring in the Earth's oceans, e.g. the Gulf Stream



• Consider barotropic, non-divergent flow on an equatorial β -plane. The x and y components of the equation of motion and continuity equation are

$$-\beta yv = -\frac{\partial \Phi}{\partial x} - r(u - u_0(y)) \tag{1}$$

$$\beta y u = -\frac{\partial \Phi}{\partial y} - rv \tag{2}$$

$$\frac{\partial u}{\partial x} + \frac{\partial v}{\partial y} = 0 \tag{3}$$

- Where r is the surface drag parameter and $u_0(y)$ is the imposed zonal flow
- Take $\sqrt{(2)}/\sqrt{x}$ $\sqrt{(1)}/\sqrt{y}$ to obtain a vorticity equation

$$\beta v = -r \left(\frac{\partial v}{\partial x} - \frac{\partial u}{\partial y} \right) - r \frac{du_0(y)}{dy}$$

• Or, in terms of streamfunction ψ

$$\beta v + r \nabla^2 \psi = -r \frac{du_0(y)}{dy} \tag{4}$$

• For solsticial conditions on Mars, we can approximate the basic, thermally-forced zonal flow as

$$u_0(y) = U_0 \sin\left(\frac{\pi y}{L}\right); \text{ for } -\frac{L}{2} < y < \frac{L}{2}$$

• Hence (4) becomes

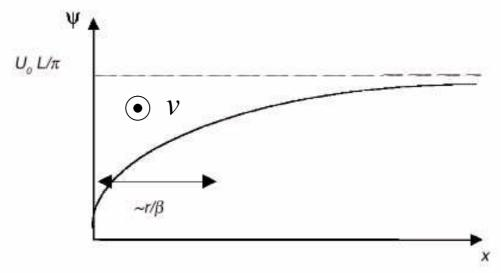
$$\beta \frac{\partial \psi}{\partial x} + r \nabla^2 \psi = -\left(\frac{r\pi U_0}{L}\right) \cos\left(\frac{\pi y}{L}\right) \tag{5}$$

• This has the general (separable) solution

$$\psi = \left[A_1 \exp(ax) + A_2 \exp(bx) + U_0 L / \pi \right] \cos\left(\frac{\pi y}{L}\right)$$

• Where
$$a,b = -\frac{\beta}{2r} \pm \left(\frac{\beta^2}{4r^2} - \frac{\pi^2}{L^2}\right)^{1/2}$$

Western boundary currents



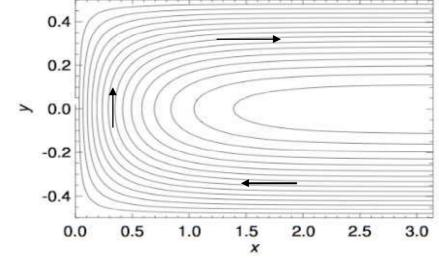
- Boundary conditions are $\psi = 0$ at x = 0 and ψ is bounded as $x \to \infty$.
- Also take $\partial \psi / \partial y = U_0$ at y = L/2 and $\partial \psi / \partial y = -U_0$ at y = -L/2.
- We take the low friction limit, $r \rightarrow 0$, which implies $a \rightarrow 0$ and $b \rightarrow -\beta/r$.
- The solution then tends to the form

$$\psi = \left(\frac{U_0 L}{\pi}\right) \left[1 - \exp\left(\frac{-\beta x}{r}\right)\right] \cos\left(\frac{\pi y}{L}\right)$$

Cross-equatorial WBCs

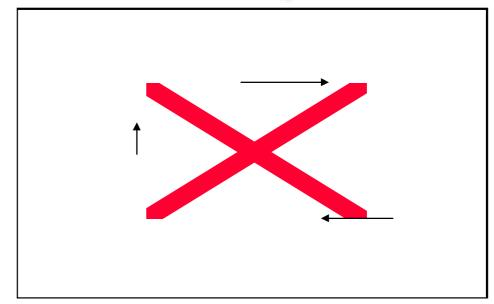
• Moderate friction:

$$\beta/r=2$$



• Weak friction:

$$\beta/r = 5$$




'Monsoonal' WBCs on Mars: SGCMs

• Oxford SGCM: T21L20

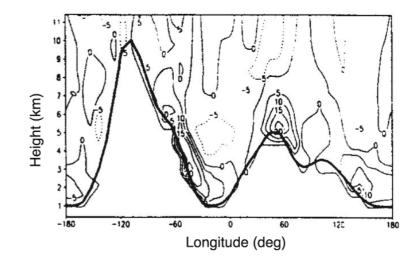
• Oxford SGCM: T42L20



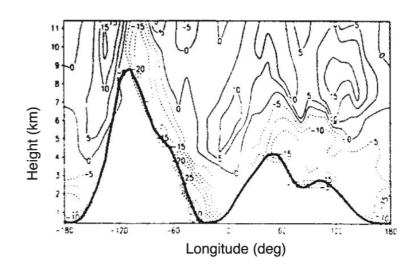


'Monsoonal' WBCs on Mars: full GCMs

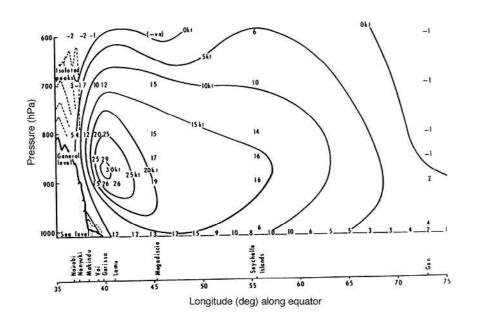
NASA Ames
 GCM: NH winter



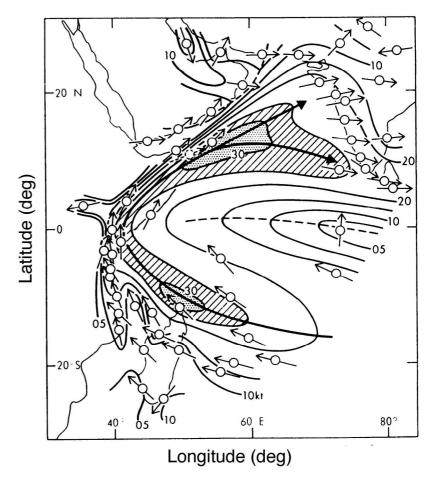
NASA Ames
 GCM: SH winter




The East African Monsoon Jet




- A 'monsoonal' WBC in the Earth's atmosphere
- Discovered in the 1960s
 - J. Findlater (1969, Quart. J. R. Meteorol. Soc., 95, 362)



Martian spiral cyclones





- Small-scale cyclonic storms in NH summer (Viking orbiter images)
- Visible in H₂O ice clouds

Baroclinic instability on Mars

- Stable stratification and N-S temperature gradient ->
- Sloping convection
- Eady model predicts growing modes for

$$\lambda_c \ge 2.6 \frac{NH}{f_0}$$

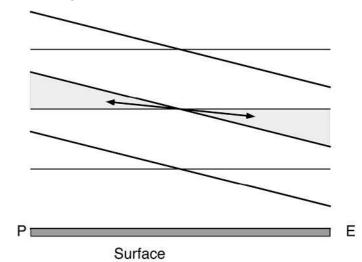
Maximum growth rate at

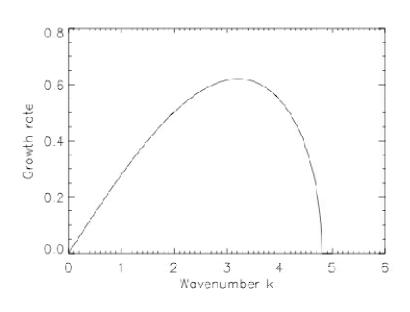
$$\lambda_{\text{max}} \approx 3.9 \frac{NH}{f_0}$$

With e-folding timescale

$$\tau_{\rm max} \approx 3.2 \frac{N}{f_0 \Lambda}$$

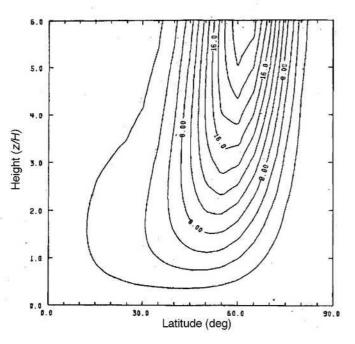
- For Mars, $N\sim10^{-2}$ s⁻¹, $H\sim10$ km, $f_0\sim10^{-4}$ s⁻¹ and $\Delta U\sim50$ m s⁻¹
- -> λ_{max} ~3900 km (m ~2-3 at 60° lat.); τ_{max} ~ 17 hours

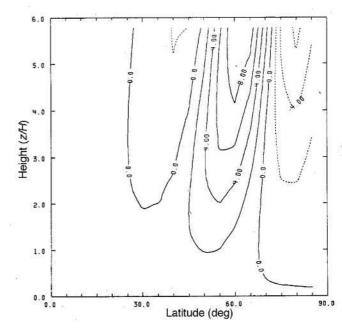




Baroclinic instability in the Martian atmosphere:

Barnes (1984) J. Atmos. Sci., 41, 1536-1550

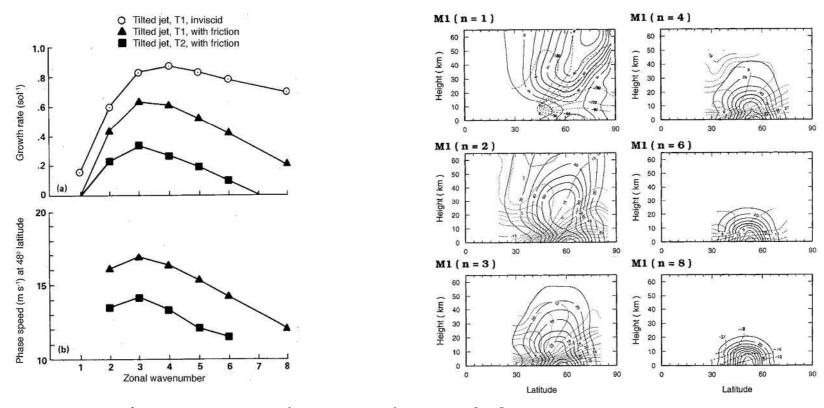




- Reasonably realistic mid-latitude zonal jet
- Q_v changes sign in latitude, and at the ground
 - Baroclinic and/or barotropic instability

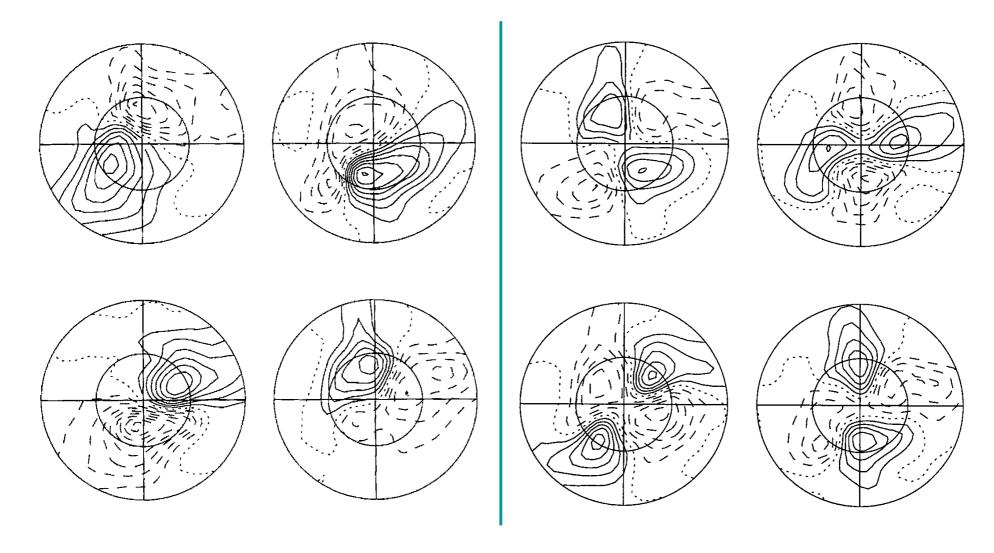
'Realistic' baroclinic instability on Mars

[Tanaka & Arai (1999) Earth Plan. Space, **51**, 225-232]



- Maximum growth around m = 2-3
- Low *m* growing waves are deep *internal modes*
- Higher *m* growing waves are shallow *external modes*

Mars GCM: transient patterns in surface pressure

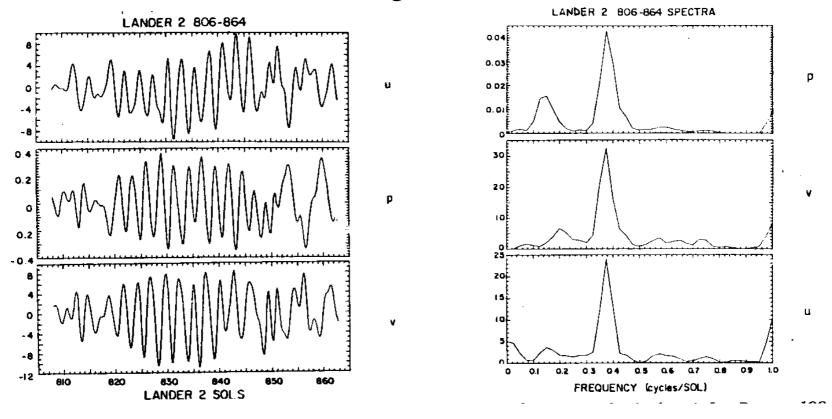


Mars GCM: transient patterns in surface pressure

QuickTime[™] and a Video decompressor are needed to see this picture.

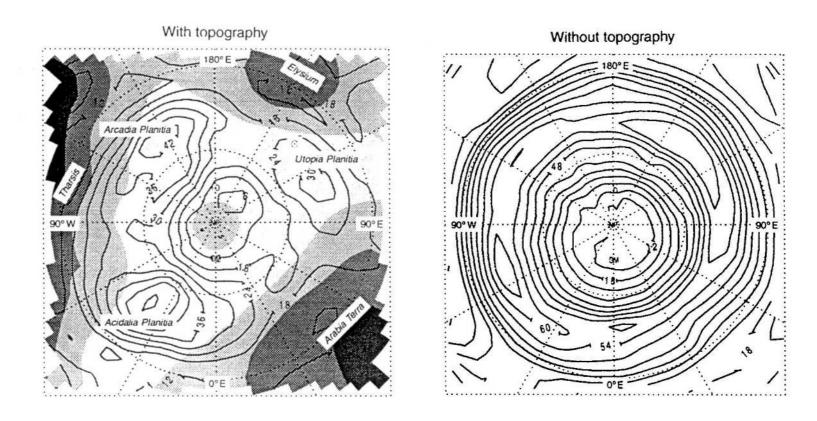
Mars: surface variations

Viking Lander 2



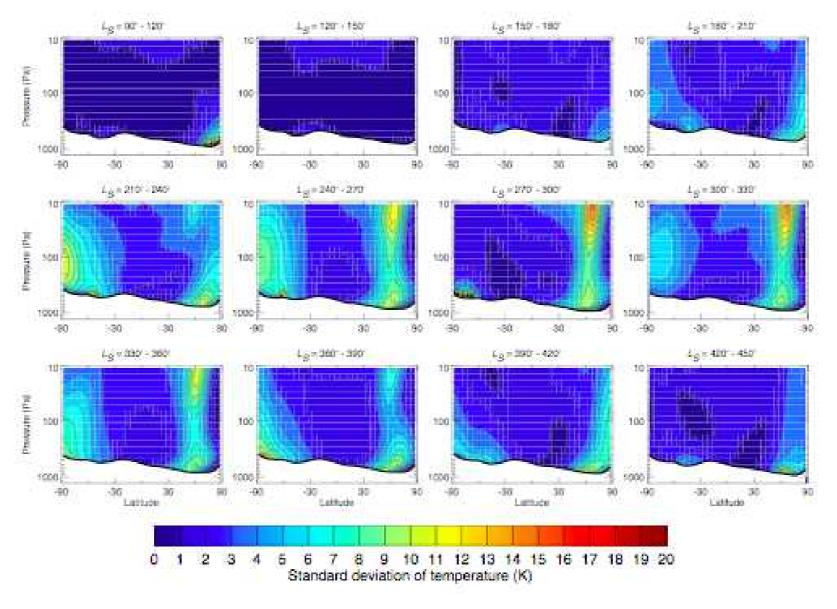
- p_s,u,v band-passed filtered (2-20 sol period)
- Spectral analysis of 60 sol records

Mars GCM: storm tracks

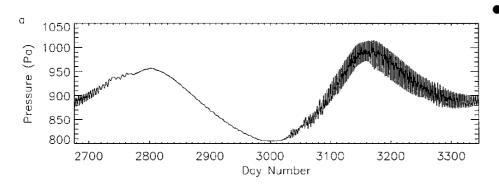


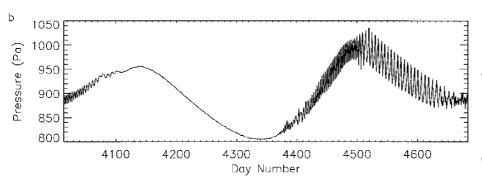
- Eddy heat fluxes, KE and variances concentrated into a band of latitudes
- Modulated by topography

Baroclinic <T'2>1/2 vs season



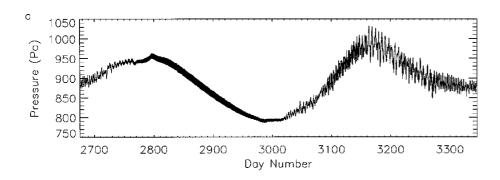
Low-dimensional dynamics?

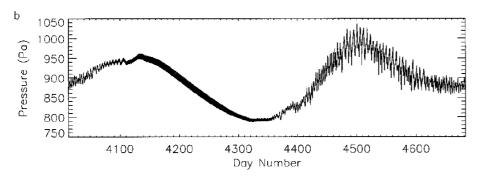




- 'Thought experiment' using a GCM
 - Simulation of Martian circulation
 - WITH seasonal variations
 - WITHOUT diurnal variations
- Baroclinic instability absent in summer
- Baroclinic waves~perfectly periodic in winter...

Low-dimensional dynamics?






- 'Thought experiment' using a GCM
 - Simulation of Martian circulation
 - WITH seasonal variations
 - WITH diurnal variations
- Baroclinic instability absent in summer
- Baroclinic waves now CHAOTIC in winter...

Baroclinic storms on Mars

- Active and strong in autumn-winter-spring seasons
- Weak/shallow or absent in summer
- Dominated by planetary wavenumbers 1-3
 - Deep 'internal' baroclinic modes?
- Almost regular & persistent in time cf Earth
- Closer to marginal stability than Earth?

Fronts and cyclones

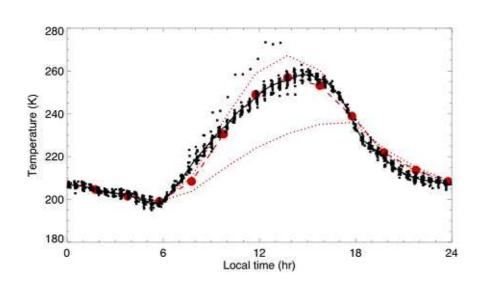


North polar dust storm (MOC)

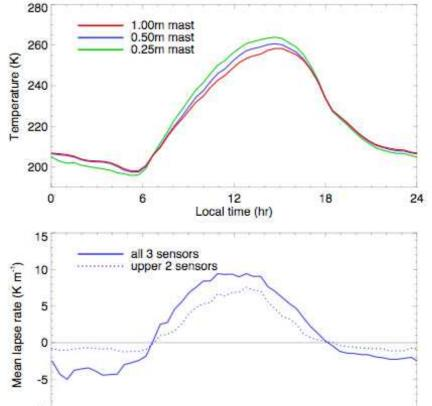


N. hemisphere summer storm

Diurnal cycles (MPF)



- Very repeatable variation of T(t) each day
- Diurnal tide dominant in NH summer



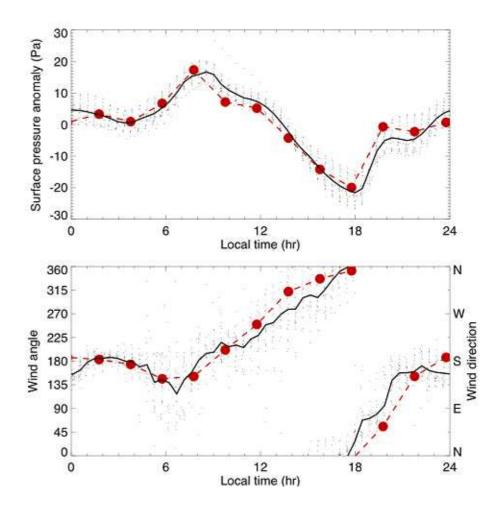
Local time (hr)

18

24

Mars - Thermal Tide

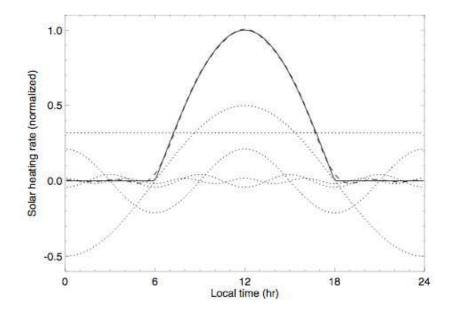
- Amplitude and phase of tide very repeatable
- Well predicted in Mars GCMs



QuickTime™ and a Animation decompressor are needed to see this picture.

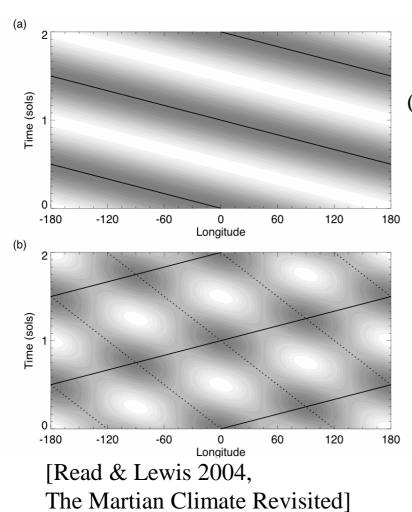
Migrating thermal tides

- Response to diurnal atmospheric heating
- Projects onto several zonal Fourier components
 - Diurnal tide
 - $S=1 \sigma=-1/2$
 - Vertical wavelength ~30 km
 - Semi-diurnal tide
 - $S=2 \sigma=-1$
 - Vertical wavelength >100 km



[Image source: Read & Lewis 2004, The Martian Climate Revisited]

Non-migrating tides & planetary wave resonance?

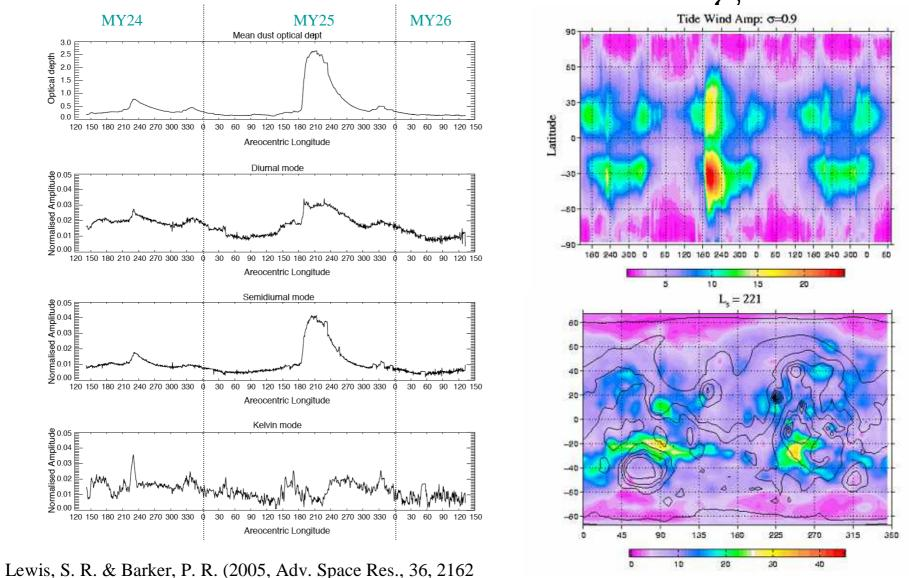


 Basic migrating tides of the form

 $(u,v,\Phi) = \text{Re}(u(\phi),v(\phi),\Phi(\phi))\exp[i(s\lambda - 2\Omega\sigma t)]$

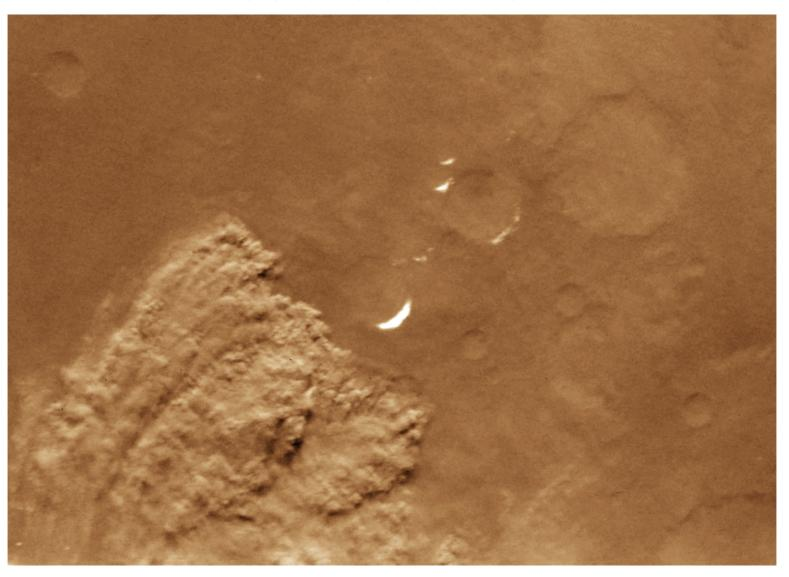
- Interaction/modulation by topography -> 'nonmigrating' components
 - E.g. between diurnal tide $(s=1, \sigma=-1/2)$ with s=2 topography, leads to
 - Westward (s=3, $\sigma=-1/2$) AND
 - Eastward (s=1, $\sigma=1/2$)
- Resonance with free s=1
 Kelvin mode...?

Thermal tides: dust & lifting?



& Wilson, J., Lewis, S. R. & Montabone, L. (2008, 3rd Int Workshop on the Mars Atmosphere, Williamsburg, Va)

Local dust storms




Global Dust Storm of 2001 (MGS/MOC)



Dust Devils on Mars (MGS/MOC)

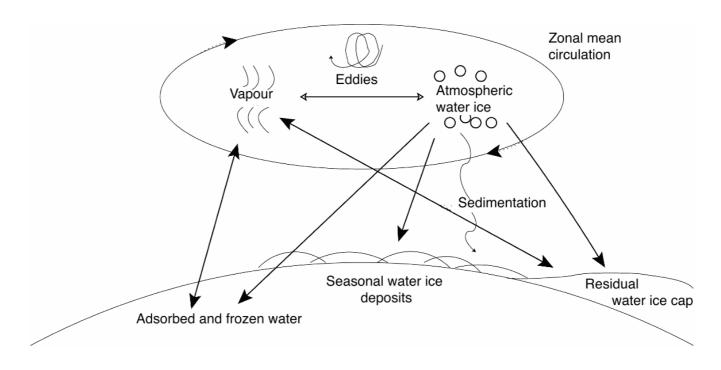
- -Convective vortices
- Dust columns
- Streaks and tracks



Dust Devil seen from Spirit Rover

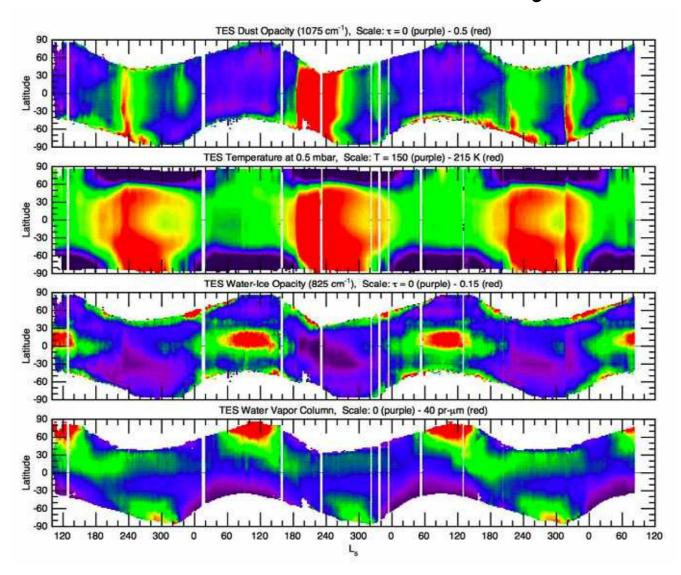
QuickTime™ and a GIF decompressor are needed to see this picture.

Mars Water Cycle



- Water mostly in frozen form at the surface
- Seasonal exchanges with the atmosphere
 - Water vapour (measured in precipitable microns!)
 - Ice clouds

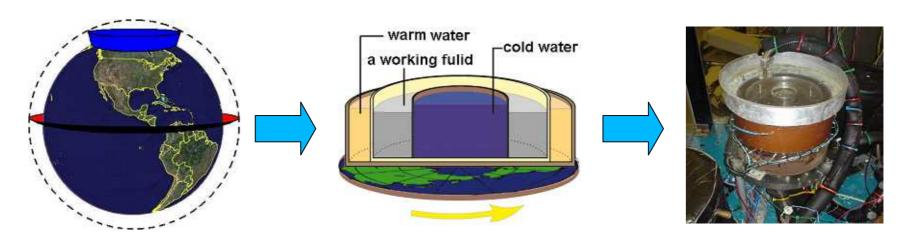
Mars dust and water cycles



The story so far....

- Martian atmospheric structure determined largely by local radiative balance, modified by convection and transport
 - Hadley flow in tropics
 - Baroclinic storms in mid-high latitudes [but not throughout the year!]
 - Thermal tides very significant
 - Topography very significant
- Dust and water cycles
- Somewhat similar to Earth
 - Different emphases
 - Why are they different?
 - part of a more systematic picture?

Laboratory Analogues of Planetary Atmospheric Circulation Systems



- Baroclinic instability
- a potential energy releasing instability in the atmosphere and oceans



QuickTime™ and a QuickDraw decompressor are needed to see this picture

Parameters to describe the operating conditions

- Force scaling
 - Coriolis to viscous

$$\frac{4\Omega^2 L^4}{v^2}$$

$$Ta = \frac{4\Omega^2 (b-a)^5}{v^2 d}$$

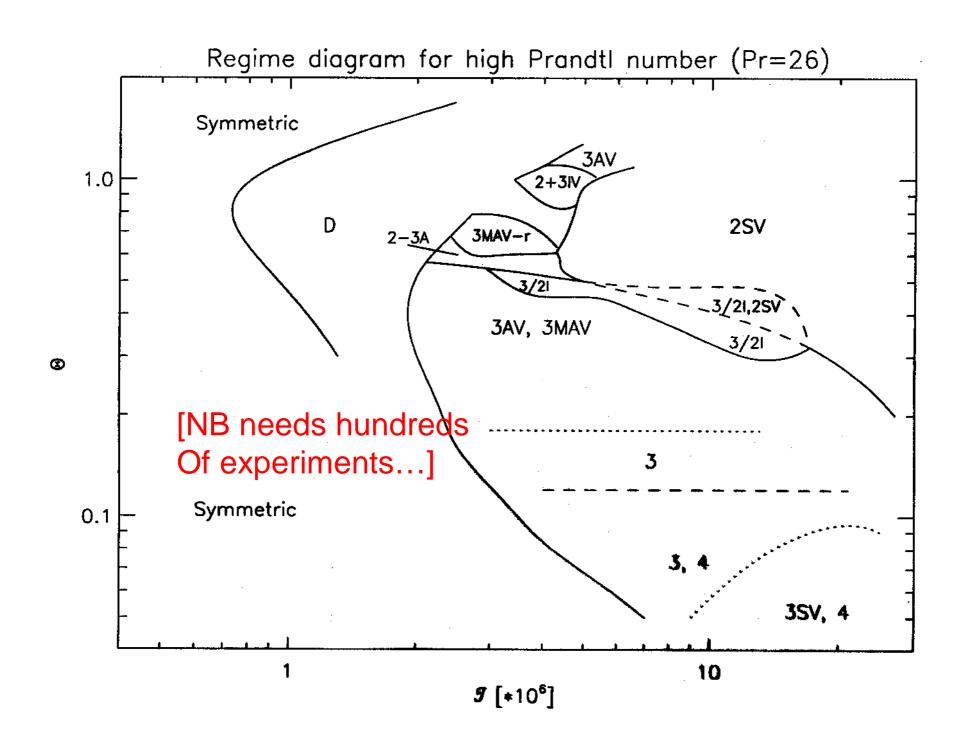
Taylor Number

$$\frac{U}{2\Omega L}$$

• Using geometry and geostrophic thermal wind

$$\Theta = \frac{g\alpha \,\Delta T \,d}{\Omega^2 \,(b-a)^2}$$

Θ (thermal Rossby number)



Planetary parameters

Thermal Rossby and/or Burger number

$$\Theta = \frac{g\Delta\theta_y H}{\Omega^2 R^2 \theta_0} \qquad \text{or} \qquad Bu = \frac{N^2 H^2}{\Omega^2 R^2}; \ [N^2 = (g\partial\theta/\partial z)/\theta_0]$$

Rhines lengthscale (based on thermal wind)

$$L_{Rh} = \pi \left(\frac{g\Delta\theta_{y}H}{2\Omega^{2}\theta_{0}} \right)^{1/2} \quad \text{-> Jet number} \quad N_{J} \approx \frac{R\Omega}{\pi} \left(\frac{2\theta_{0}}{g\Delta\theta_{y}H} \right)^{1/2}$$

• Dissipation parameter[?]

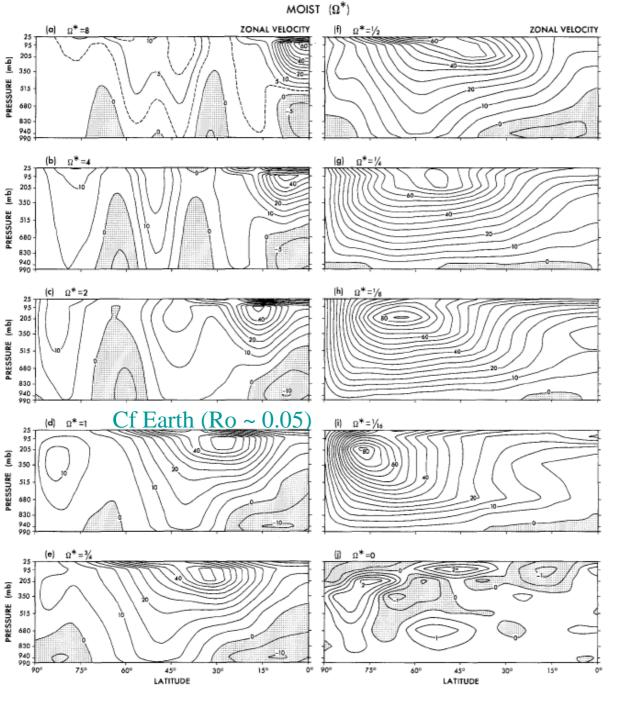
$$F_r = 4\Omega^2 \min(\tau_{rad}^2, \tau_{fr}^2); \quad [\text{cf } Ta = 4\Omega^2 \tau_{visc}^2] \quad \Delta\theta_y \& \quad z\theta?$$

NB - How to estimate/*predict*

$$\Delta\theta_{y}$$
 & $z\theta$

Planetary parameters

Planet	Θ	Bu	N_{J}	$4\Omega^2 \tau_R^2$
Earth	0.06	0.04	1.77	155000
Mars	0.19	0.08	0.90	44
Venus	377	268	0.045	16450
Titan	18.5	23.6	0.17	75000



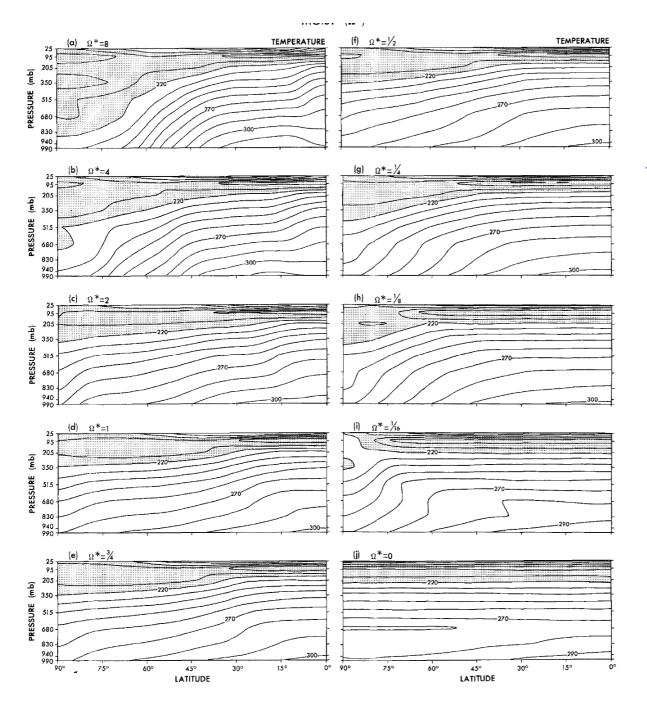
Cf Mars? (Ro ~ 0.15)

Varying Ω in a terrestrial GCM (Williams 1988)

(R42L9)

From previous considerations

- $N_J \sim R\Omega$ (if $\Delta\theta_V \sim constant$)
- Baroclinic instability shuts off at $\Omega < \Omega^*/4$




Varying Ω in a terrestrial GCM (Williams 1988)

(R42L9)

From previous considerations

- $N_J \sim R\Omega$ (if $\Delta\theta_V \sim constant$)
- Baroclinic instability shuts off at $\Omega < \Omega^*/4$
- $\Delta\theta_y$ increases sharply as Ω_1



Varying Ω in a terrestrial GCM (Williams 1988)

(R42L9)

From previous considerations

- $N_J \sim R\Omega$ (if $\Delta\theta_y$ ~constant)
- Baroclinic instability shuts off at $\Omega < \Omega^*/4$

"Closure" for $\Delta \theta_y \& z\theta$

- a 'macroturbulent' approach?
- Baroclinic 'adjustment' (e.g. Stone 1978)?
 - Flow adjusts to 'critical stability' limit...? [see also Schneider & Walker 2004, 2006]
- Mixing length/eddy diffusion parameterization (e.g. Held 1999)?

$$\Delta\theta_{y} \approx \frac{\Delta\theta_{Ry}}{1+6\left(\frac{cD}{Ba^{2}}\right)}$$
; where $\Delta\theta_{Ry}$ is in radiative equilibrium


- -c = specific heat capacity
- -D = 'eddy diffusion' coefficient [How to parameterize?]
- $-B = F_R / T$
- -a = planetary radius

Perspectives/Outlook

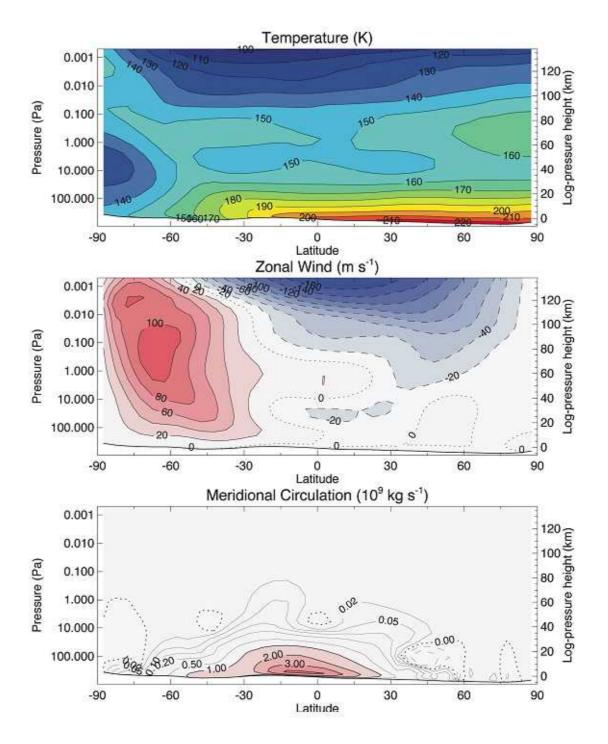
- Mars exhibits a substantially Earth-like atmospheric circulation, with some key differences:
 - Thinner, less dense atmosphere -> more radiatively dominated than Earth
 - Strong thermal tides near the surface
 - Strongly super-adiabatic convection in summer
 - No oceans or liquid water at surface -> surface temperature more seasonally variable
 - Baroclinically active, though not much during summer
 - ~Regular/persistent wave structures more predictable?
 - Strong topographical modulation of dynamical activity
 - Western boundary currents, interactions with tides.....
 - Dust cycle a major source of interannual variability
 - Strong radiative feedbacks
 - Water cycle active, though energetically not very significant [in present climate...?]
 - Water ice clouds radiatively active

Perspectives/Outlook

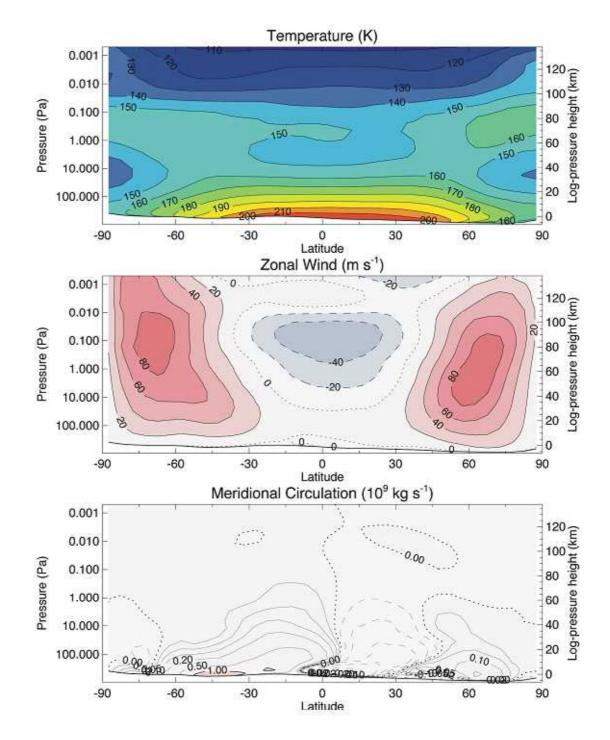
- Planet encircling dust storms how do they work?
 - Initiation AND decay?
- Is Mars' present climate static or in transition?
 - Water cycle transferring water from N S?
 - Cyclic climate changes......? [See lectures by François Forget....]
- Can we understand Mars's climate and circulation (and that of other planets) as a shift in dynamical circulation regime with parameters?
 - Dynamics of rotating, stratified fluid systems governed by at least 3-4 principal dimensionless parameters
 - especially thermal Rossby and Burger numbers
 - Ro/Bu for Mars ~ 2 x Earth -> consistent with more regular baroclinic activity?
 - Scaling behaviour of large-scale motions....development of a 'macroturbulent' approach?
- Other 'Big Questions'?
 - Origin of atmospheric methane?
 - Ice and liquid water at, or below, the surface?
 - Etc etc!



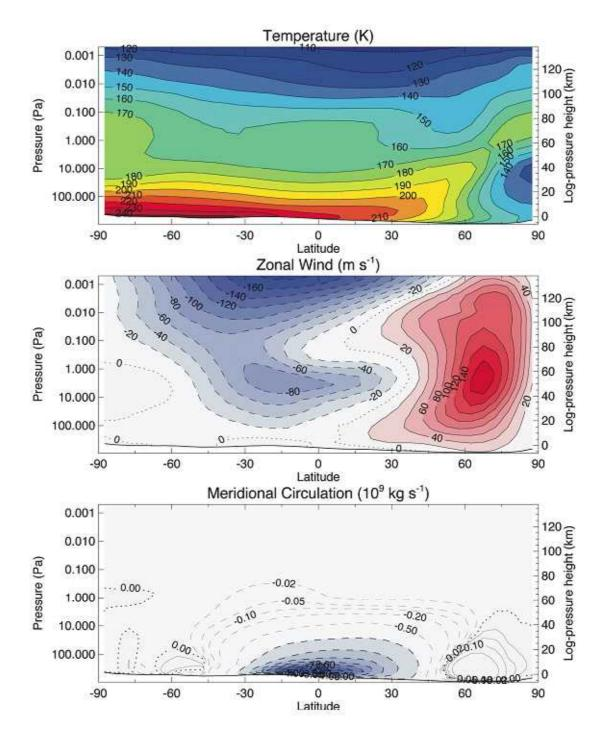
MGS dust, NH summer $(L_S = 90-120^\circ)$



MGS dust, Equinox $(L_S = 150-180^\circ)$



MGS dust, NH winter $(L_S = 240-270^\circ)$



references (1)

- Andrews, D. G., 2000: An Introduction to Atmospheric Physics. *Cambridge University Press*, p.240.
- Barnes, J. R., 1984: Linear baroclinic instability un the Martian atmosphere. *J. Atmos. Sci.*, **41**, 1536-1550.
- Findlater, J., 1969: A major low-level air current near the Indian Ocean during the northern summer. *Quart. J. R. Meteorol. Soc.*, **95**, 362-380.
- Held, Issac M., Hou, Arthur Y., 1980: Nonlinear Axially Symmetric Circulations in a Nearly Inviscid Atmosphere. *J. Atmos. Sci.*, **37**, 515-533.
- Held, Isaac M., 1999: The macroturbulence of the troposphere. *Tellus. A.*, **51**, 59-70.
- Houghton. J. T., 2002: The Physics of Atmospheres. *Cambridge University Press*, p.336.
- James. I. N., 1995: Introduction to Circulating Atmospheres. *Cambridge University Press*, p.444.
- Lewis, S. R., Barker, P. R., 2005: Atmospheric tides in a Mars general circulation model with data assimilation. *Adv. Space Res.*, **36**, 2162-2168.
- Lindzen, Richard S., Hou, Arthur Y., 1988: Hadley Circulations for Zonally Averaged Heating Centered off the Equator. *J. Atmos. Sci.*, **45**, 2416-2427.
- Read, P. L., Lewis, S. R., Bingham, S. J., Newman, C. E., 2004: Predicting Weather Condition and Climate for Mars Expeditions. *Martian Expedition Planning.*, **107**, p.3.

references (2)

- Read. P. L., Lewis. S. R., 2004: The Martian Climate Revisited: atmosphere and environment of a desert planet. *Springer/Praxis*, p.375.
- Schneider, T., Walker, C. C.,2004: Stratification-turbulence feedbacks limit nonlinear interactions between large-scale eddies in the atmosphere. AGU, Fall Meeting, abstract#A13C-05.
- Schneider, Tapio, Walker, Christopher C.,2006: Self-organization of atmospheric macroturbulence into critical state of weak nonlinear eddy eddy interactions. *J. Atmos. Sci.*, **63**, 1569-1586.
- Smith, Michael D., Pearl, John C., Conrath, Barney J., Christensen, Philip R., 2000: Mars Global Surveyor Thermal Emission Spectrometer (TES) observations of dust opacity during aerobraking and science phasing. *J. Geophys. Res.*, **105**, 9539-9552.
- Stone, Peter H., 1978: Baroclinic Adjustment. J. Atmos. Sci., 35, 561-571.
- Tanaka, H. L., Arai, M., 1999: Linear baroclinic instability in the Martian atmosphere: Primitive equation calculations. *Earth Plan. Space*, **51**, 225-232.
- Williams, Gareth P., 1988: The dynamical range of global circulations-1. *Climate Dynamics*, **2**, 205-260.
- Wilson, R. J., Lewis, S. R., Montabone, L., 2008: Thermal tides in an assimilation of three years of thermal emission spectrometer data from Mars global surveyor. *3rd Int Workshop on the Mars Atmosphere*, **1447**, 9022.